

Existing view from Ta Kwu Ling Village Towards the Project Site



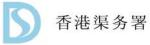
View displaying the 3D Model of the Project without Mitigation

深圳市治理深圳河办公室

Figure 12.30a

VP1 Photomontage View from Ta Kwu Ling Village (Sheet 1 of 2)





File: 0101759- Fig12.28a.cdr Date: Sep 2010

长江水资源保护科学研究所







280° 290° 300° 310° 320° 330° 340° 350° 000° 010° 020° 030° 040° 050° 060° View displaying the 3D Model of the Project with Mitigation at Day 1 Operation



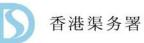
View displaying the 3D Model of the Project with Mitigation at Year 10 Operation.

深圳市治理深圳河办公室

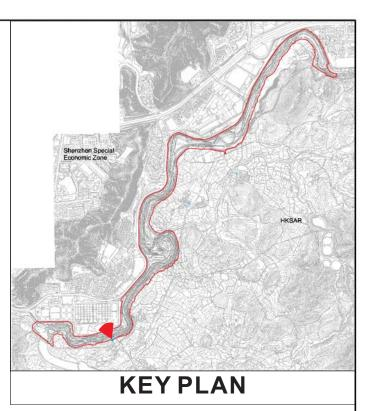
Figure 12.30b

VP1 Photomontage View from Ta Kwu Ling Village (Sheet 2 of 2)





File: 0101759- Fig12.28b.cdr Date:Sep 2010



长江水资源保护科学研究所



CHANGJIANG WATER RESOURCES PROTECTION INSTITUTE